Impact of Assimilation of Satellitederived AOD product on PM2.5 Predictions in a Regional Community Multiscale Air Quality (CMAQ) Model

Shobha Kondragunta (NESDIS/STAR) Qiang Zhao (IMSG)

JCSDA 6th Workshop on Satellite Data Assimilation, June 10-11, 2008

Acknowledgements

Jeff McQueen, Pius Lee, and Sarah Lu for providing access to NCEP computing resources and required input files to do CMAQ simulations

Outline

- Air Quality Model
 CMAQ
- Satellite data
 - GOES Aerosol Optical Depth (AOD) Retrievals
 - MODIS Aerosol Optical Depth (AOD) Retrievals
- Data Assimilation Method
 - Cressman analysis
- Model Simulations
 - Urban/Industrial haze episode
 - Wildfire smoke aerosol episode
- Verification with
 - AERONET AOD Observations
 - AIRNOW PM2.5 Observations
 - CALIPSO vertical profile

CMAQ

- A copy of NCEP developmental PM version of air quality forecast system (no updates since 2006)
- CONUS (5x) domain: 442x265
 with 12 km resolution
- Vertical: 22 layers
- Aerosol variables: 26

- $\sim 7 \times 10^7$ aerosol observations required for IC !!!
- Satellite AOD provides 442*265~<u>10⁵</u> at most !!!

Species description	Variable Name
Accumulation mode sulfate mass	ASO4J
Aitken mode sulfate mass	ASO4J ASO4I
Accumulation mode ammonium mass	ANH4J
Aitken mode ammonium mass	ANH4J ANH4I
Accumulation mode nitrate mass	AN03J
Aitken mode nitrate mass	ANO3J ANO3I
Accumulation mode anthropogenic secondary organic mass	ANOSI
Aitken mode anthropogenic secondary organic mass	AORGAI
	AORGPAJ
Accumulation mode primary organic mass	
Aitken mode primary organic mass	AORGPAI
Accumulation mode secondary biogenic organic mass	AORGBJ
Aitken mode secondary biogenic organic mass Accumulation mode elemental carbon mass	AORGBI
	ACEJ
Aitken mode elemental carbon mass	ACEI
Accumulation mode unspecified anthropogenic mass	A25J
Aitken mode unspecified anthropogenic mass	A25I
Coarse mode unspecified anthropogenic mass	ACORS
Coarse mode marine mass	ASEAS
Coarse mode soil-derived mass	ASOIL
Aitken mode number	NUMATKN
Accumulation mode number	NUMACC
Coarse mode number	NUMCOR
Aitken mode surface area	SRFATKN
Accumulation mode surface area	SRFACC
Accumulation mode water mass	AH2OJ
Aitken mode water mass	AH2OI

GASP AOD

•4 km X 4 km horizontal resolution •Every 30 minutes daytime GOES Aerosol Optical Depth 13:45UTC 8/4/2006 GOES Aerosol Optical Depth 13:45UTC 8/3/2006 this Martin 1 . A . 100 GOES Aerosol Optical Depth 13:45UTC 8/2/2006 No. 1 No. 1 Contract In the second GOES Aerosol Optical Depth 13:45UTC 8/1/2006 1.0 1.1 1.2 1.0 1.1 1.2 1.3 1.0 1.1 1.2 1.3 0.2 0.3 0.4 0.5 0.6 0.7 0.8 0.9 1.0 1.1 1.2

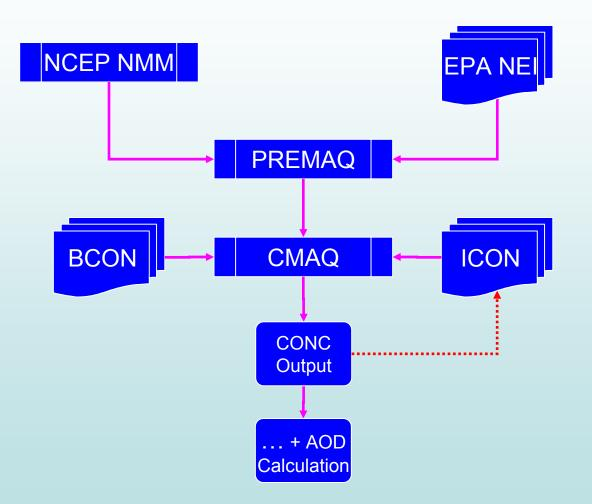
MODIS AOD

MODIS AOD Retrievals 20060905:15:35:43 - 15:43:28 -> 20060905:16 MODIS AOD Retrievals 20060905:17:13:41 - 17:22:21 -> 20060905:17 MODIS AOD Retrievals 20060905:20:31:25 - 20:39:34 -> 20060905:21 MODIS AOD Retrievals 20060905:18:51:41 - 19:00:05 -> 20060905:19 <u>ع</u>د <u>1455</u> 0.7 0.1 0.3 0.5 0.9 0.3 0.7 0.1 0.5 0.9

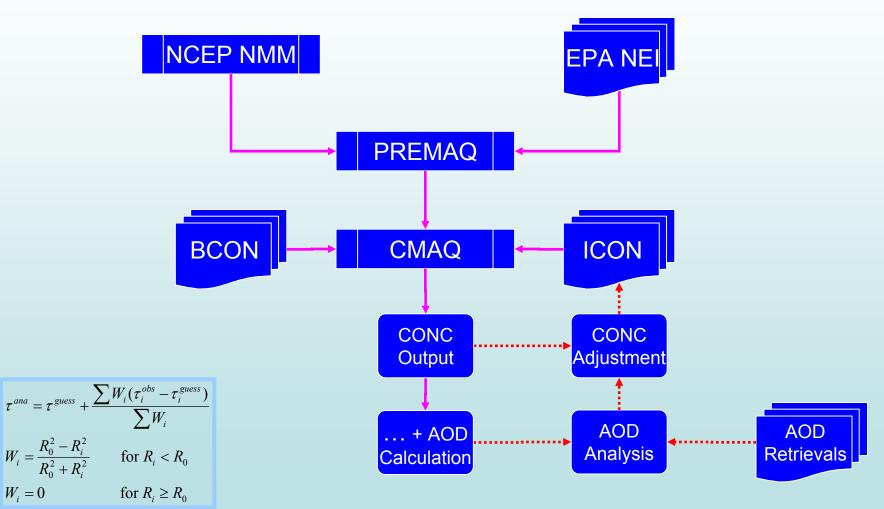
•More accurate AOD retrievals from advanced instruments

•Limited temporal resolution

Schematics of AQF System



Schematics of AQF System

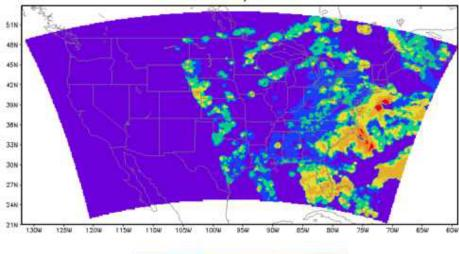


An Example of AOD Analysis

FIRST GUESS 51N 48N 45N -42N 39N 36N 33N 30N 27N 24N 21N 1300 100% 65W 125W 120W 115W 1104 105W 950 7ŚW 70W -6Ô4

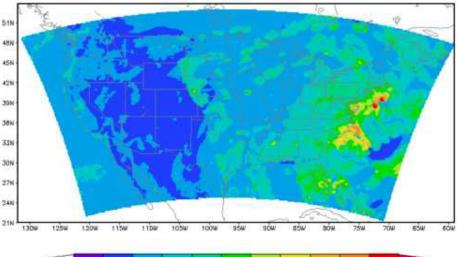
GOES Aerosol Optical Depth 12:15UTC 8/1/2006

ANALYSIS/GUESS



1 1.5 2 3 5 7

ANALYSIS 2nd SCAN



0.5 0.1 0.15 0.2 0.3 0.5 0.7 0.9 1.1 1.3 1.5 1.7 geog. couvries

GRADS: COLA/RES

Aerosol Concentrations Adjustment

ana $C^{ana} = C^{guess}$ guess

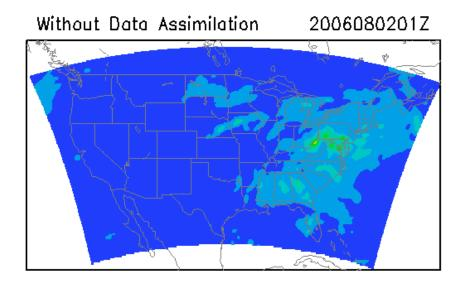
• Number, surface area and mass concentrations of all aerosol species in all layers are adjusted the same way, so that the size, type and vertical distributions from the first guess are all kept the same

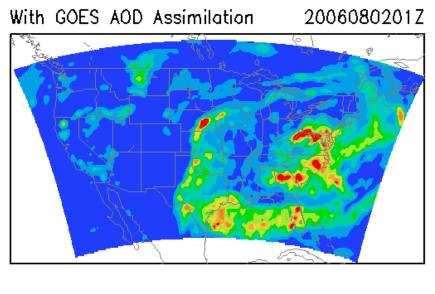
Eastern U.S. Urban/Industrial Haze Episode

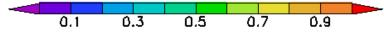
- July 30-August 6, 2006
- Eastern US
- Hot and humid weather
- Industrial Haze
 - Ozone and PM violations

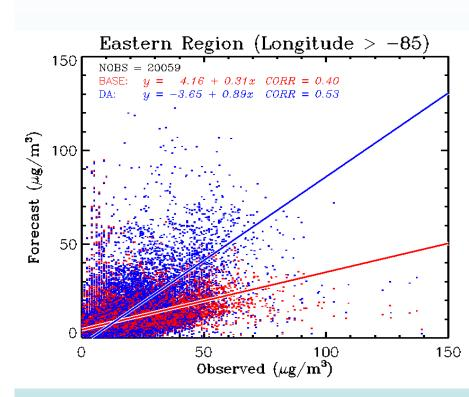


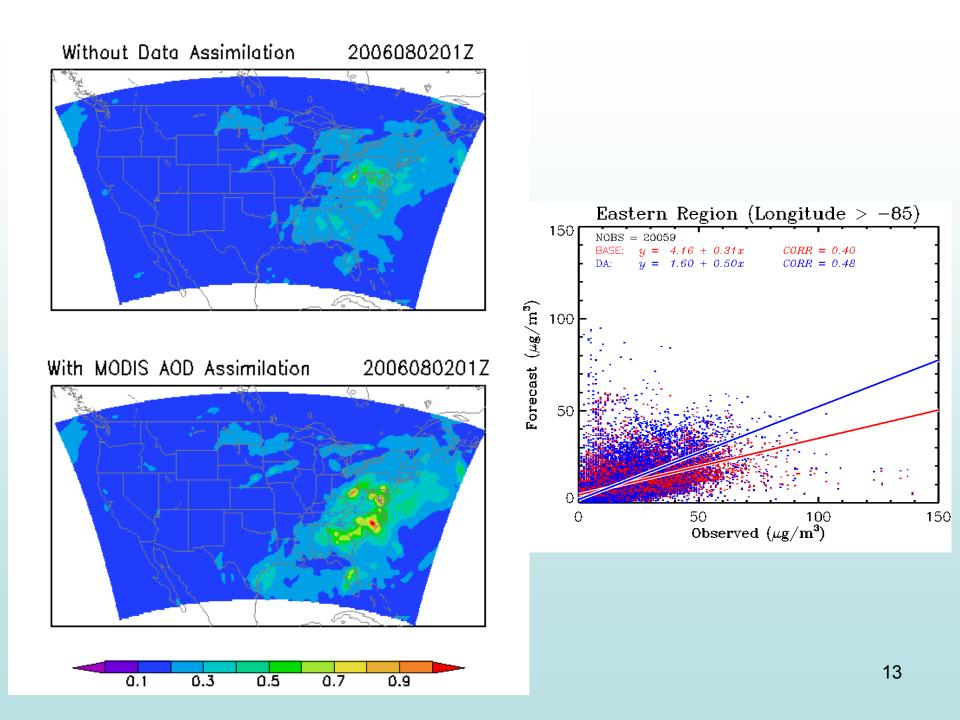
Image source, UMBC smog blog (http://alg.umbc.edu/usaq/images/20060 801img.jpg)





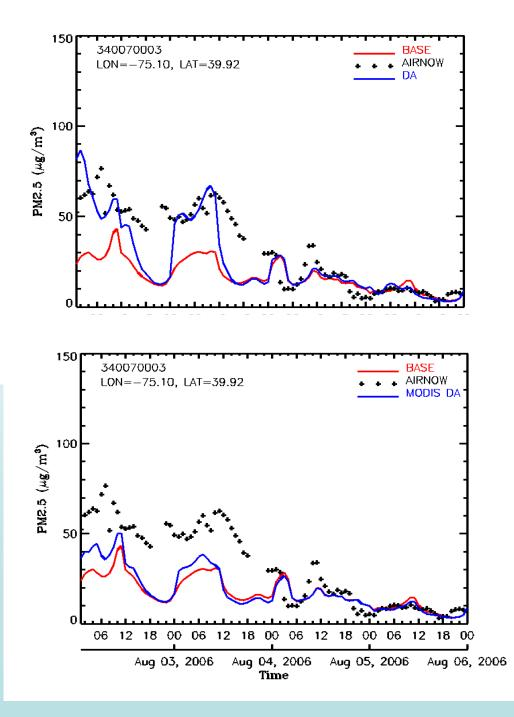


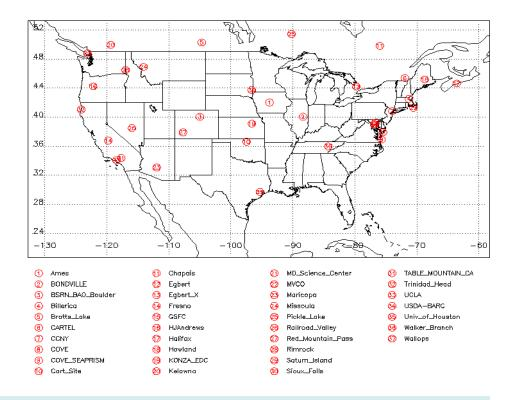




Time Series of PM2.5

- Hourly GOES AOD assimilation improves model PM2.5 predictions compared to MODIS AOD assimilation
- Model doesn't retain the assimilated information in night time

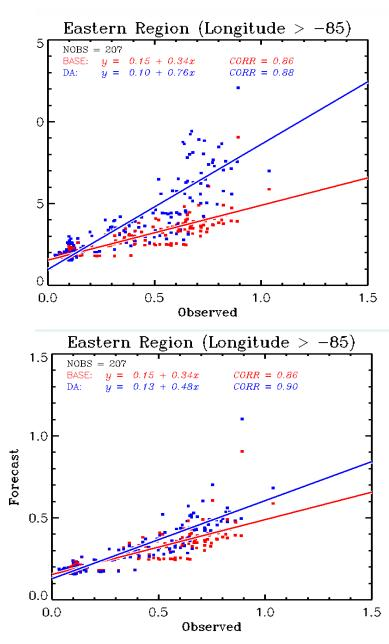




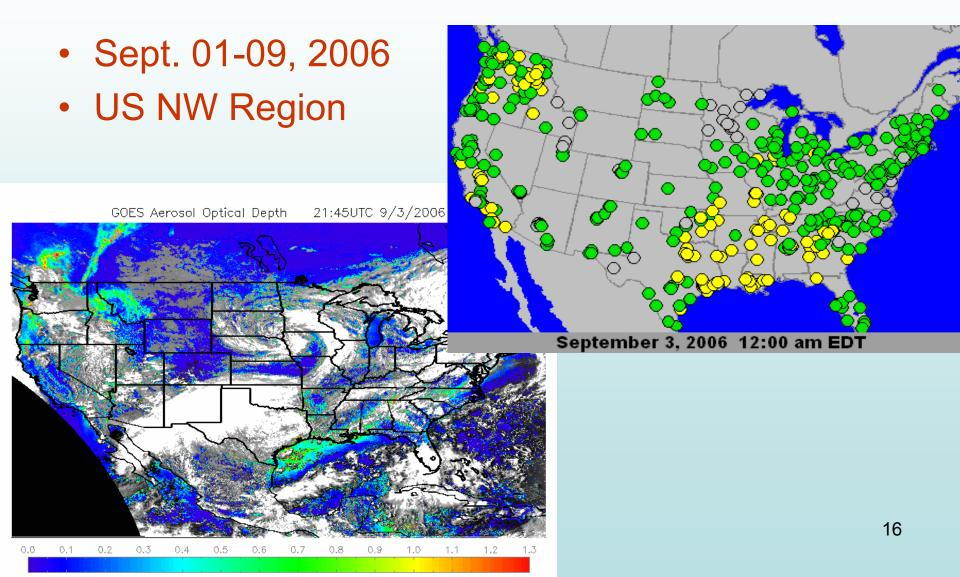
CMAQ VS AERONET (AOD)

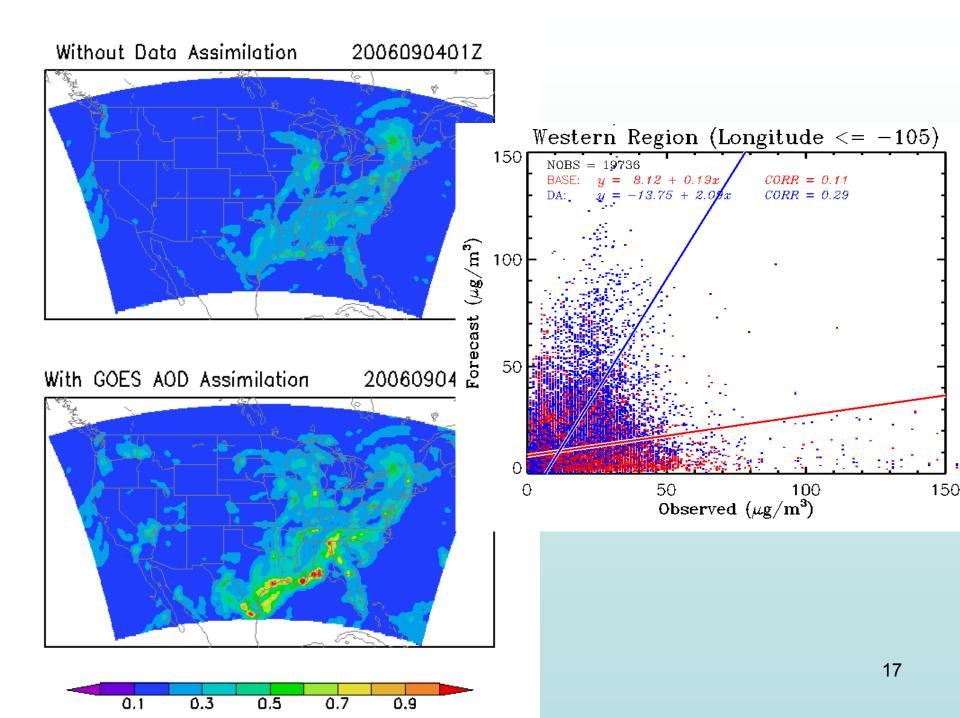
Top right panel: GOES assimilation

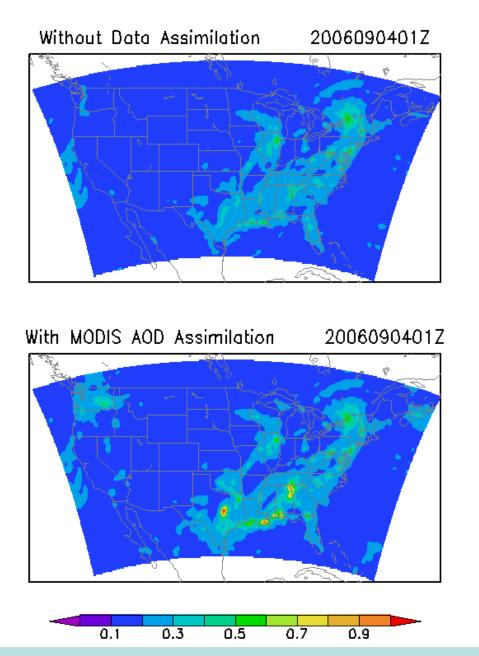
Bottom right panel: MODIS assimilation

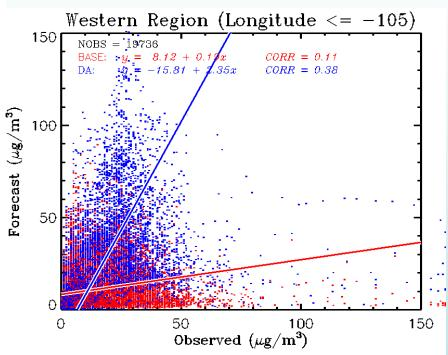


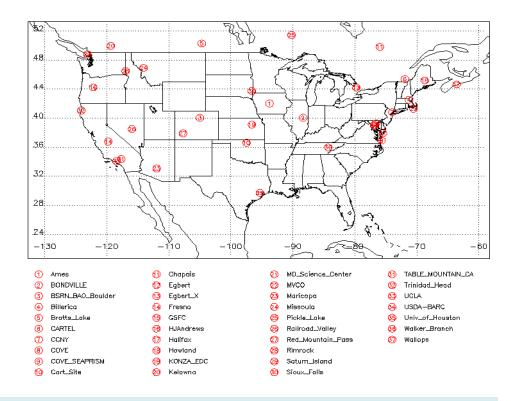
A Wildfire Episode







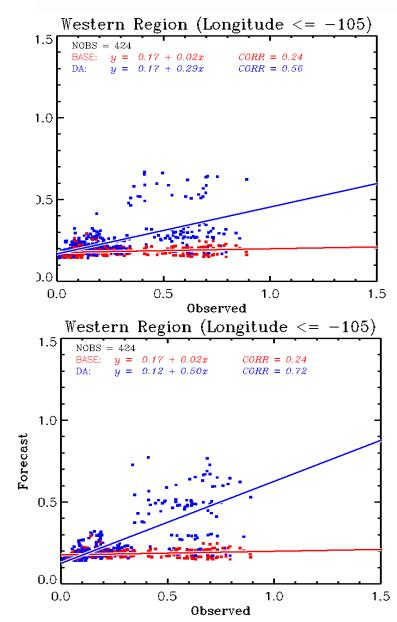




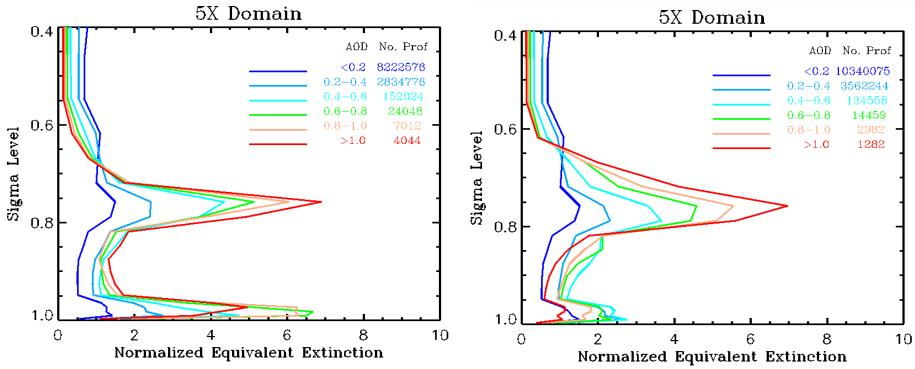
CMAQ VS AERONET (AOD)

Top right panel: GOES assimilation

Bottom right panel: MODIS assimilation

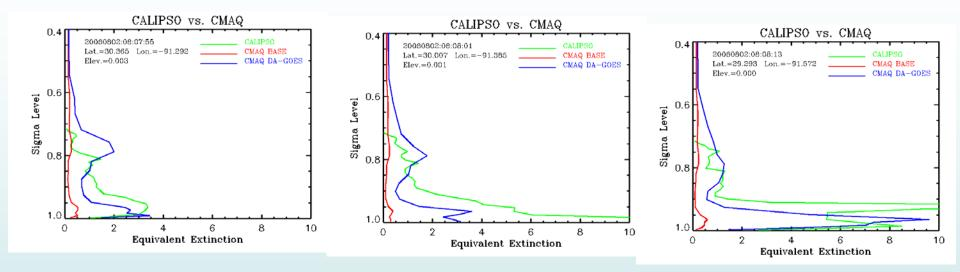


Aerosol Vertical Distribution



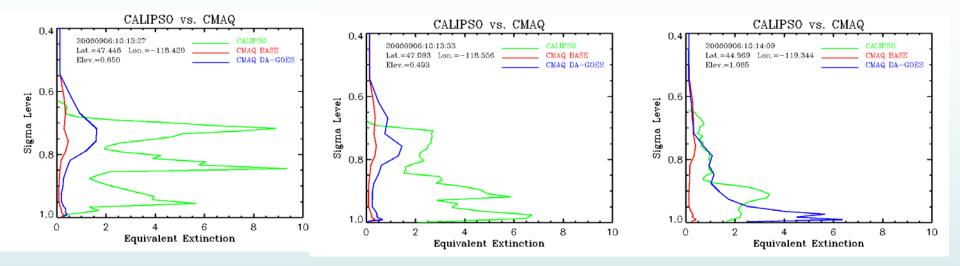
- In general, CMAQ aerosols have a gaussian distribution with two peaks. One near the surface and one near 850 mb
- This profile needs evaluation. Since aerosol sources are near the surface (with some exceptions), there should be a vertical gradient in aerosols with peak concentrations near the surface

Comparison of CMAQ and CALIPSO Vertical Profiles of Aerosols (Sulfate Episode)



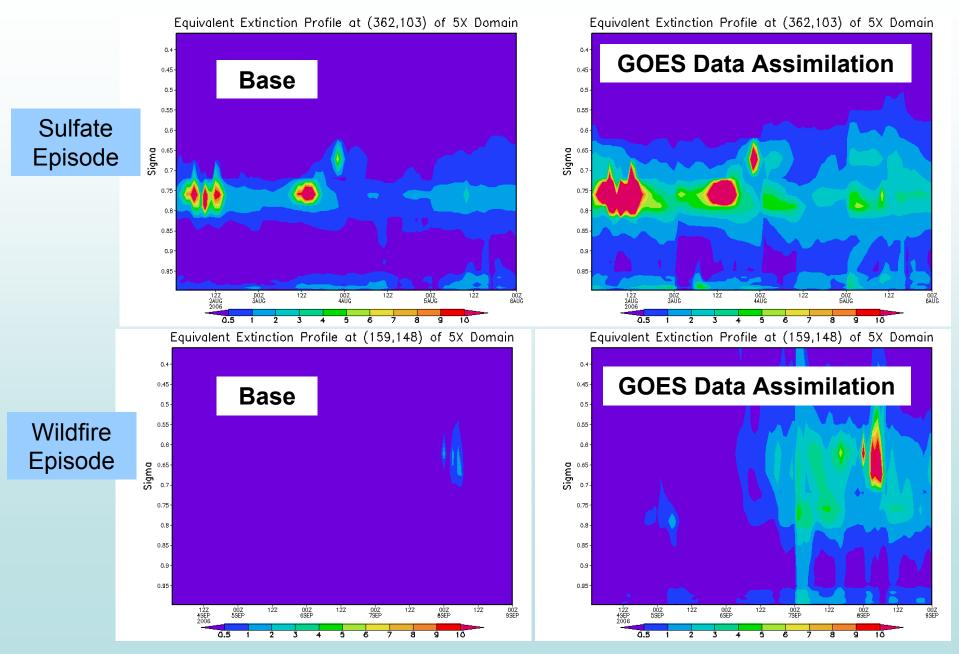
 Since assimilation tunes the profile by same ratio everywhere and aerosols were confined to the boundary layer, improvements at the surface are observed.

Comparison of CMAQ and CALIPSO Vertical Profiles of Aerosols (Wildfire Episode)



- Assimilation tunes aerosol concentrations based on CMAQ aerosol vertical profile
- Since assimilation tunes the profile by same ratio everywhere, aerosol concentrations are amplified in the region where aerosols peak. Thus, aerosol concentrations near the surface can be underestimated/overestimated despite data assimilation

Height – Time Cross-section of Aerosol Extinction



Conclusions

- Aerosol assimilation studies show a big impact on CMAQ PM2.5 predictions
 - GOES AODs have a bigger impact on PM2.5 predictions than MODIS. Specifically due to frequent updates of CMAQ initial conditions with GOES compared to MODIS
 - Improvements depend on
 - Original CMAQ aerosol vertical profile
 - Quality of satellite data
 - An objective way to determine altitude dependent tuning of aerosol concentrations is required
 - Investigate how to use OMI AI for this application
- Assimilation using GSI methodology is currently under development